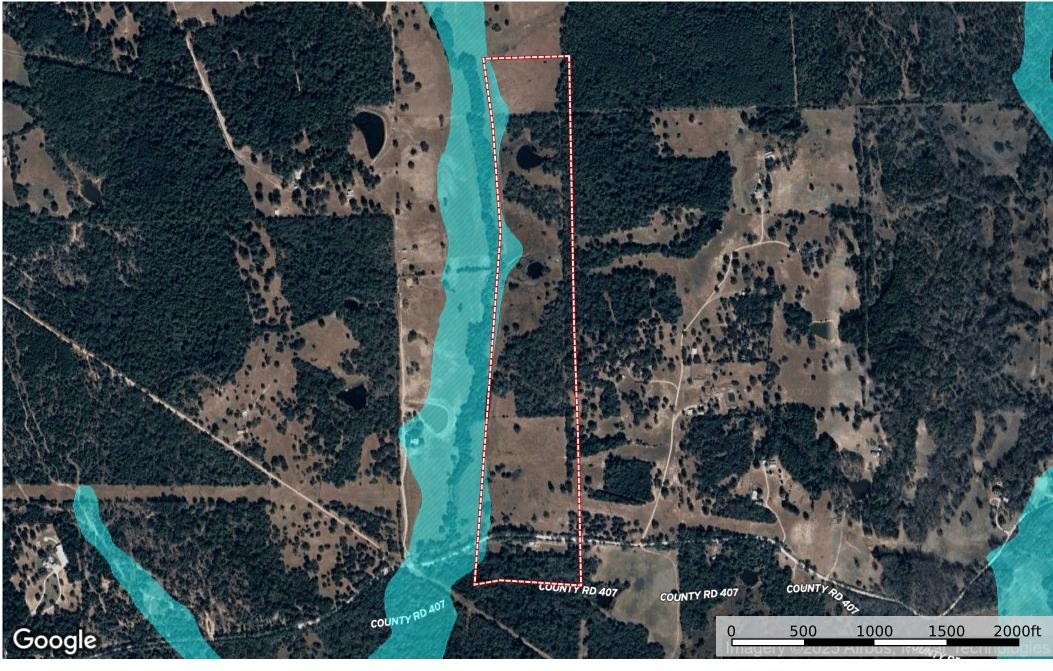


Boundary







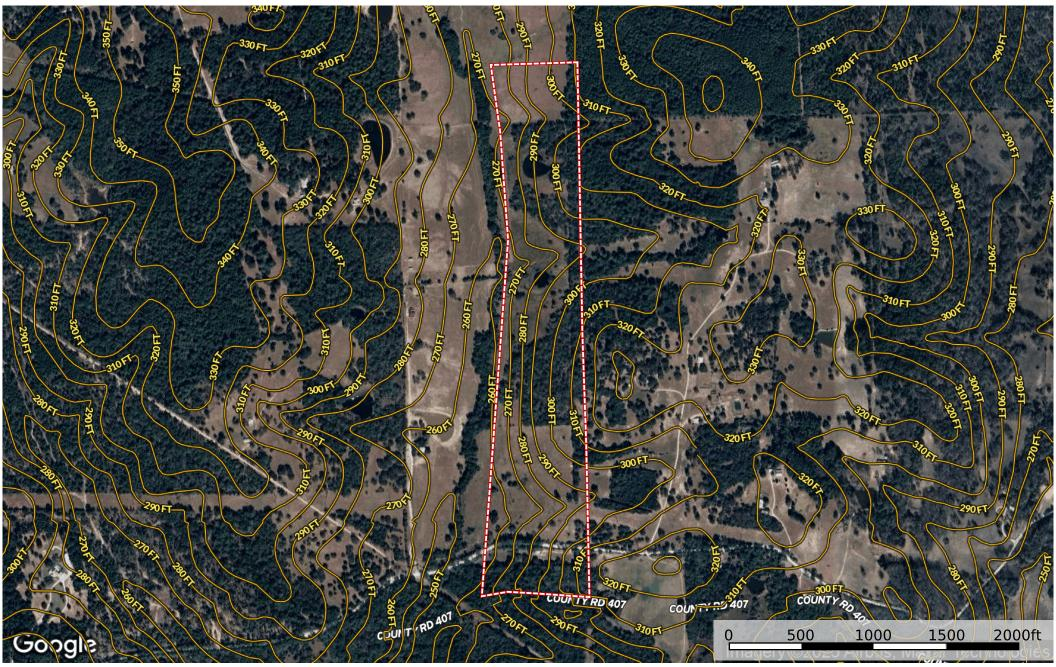
Boundary 100 Year Floodplain Floodplain Floodway

Unmapped/ Not Included

Special



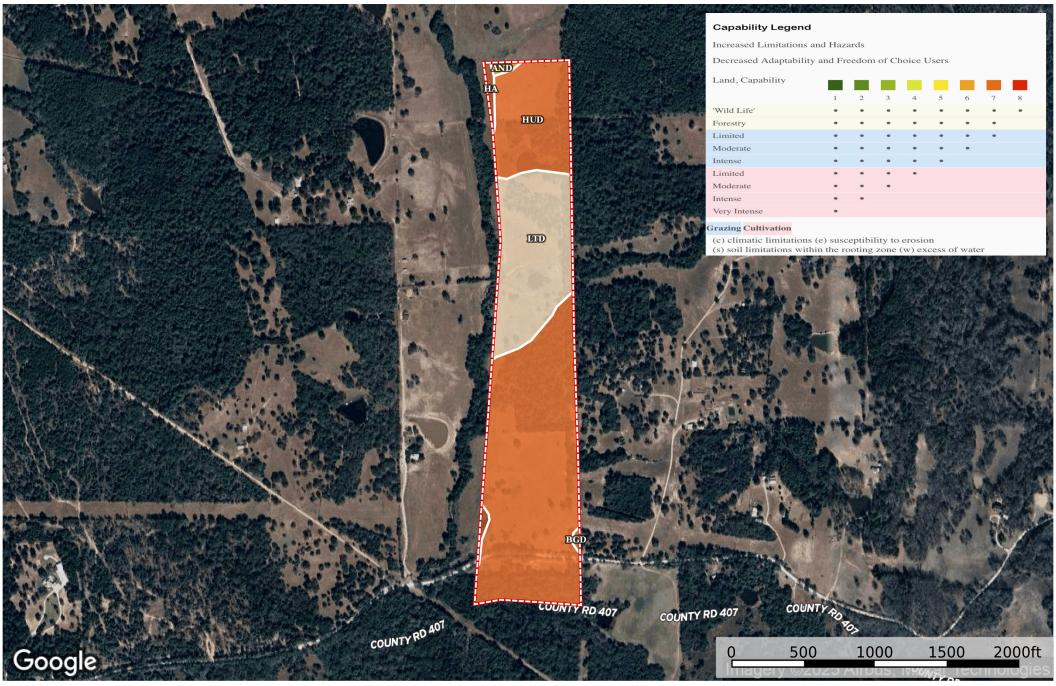




Boundary







SOIL CODE	SOIL DESCRIPTION	ACRES	%	CPI	NCCPI	CAP
HuD	Huntsburg loamy fine sand, 5 to 8 percent slopes	36.01	72.05	0	40	6e
LtD	Latium clay, 5 to 8 percent slopes	12.82	25.65	0	41	6e
Ha	Hatliff fine sandy loam, frequently flooded	0.73	1.46	0	31	5w
AnD	Annona fine sandy loam, 5 to 8 percent slopes	0.28	0.56	0	54	6e
BgD	Boy loamy fine sand, 1 to 5 percent slopes	0.14	0.28	0	24	3s
TOTALS		49.98(100%	-	40.16	5.98



The information contained herein was obtained from sources deemed to be reliable. Land id™ Services makes no warranties or guarantees as to the completeness or accuracy thereof.