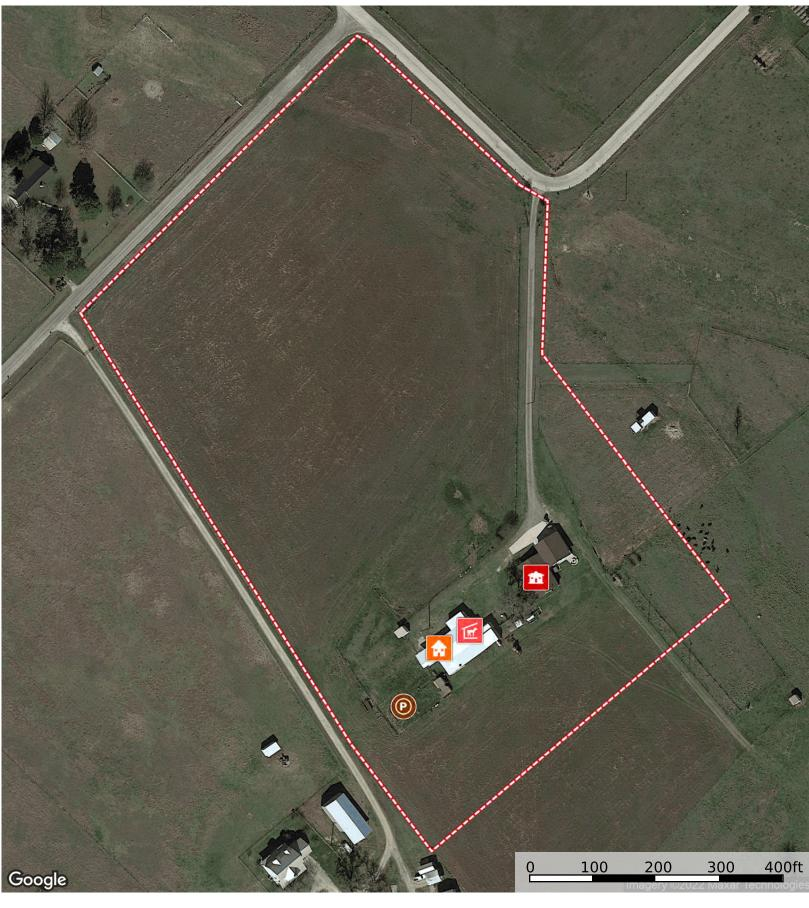
Brazos County, Texas, 15 AC +/-





Horse Stall

Barndominium Main House

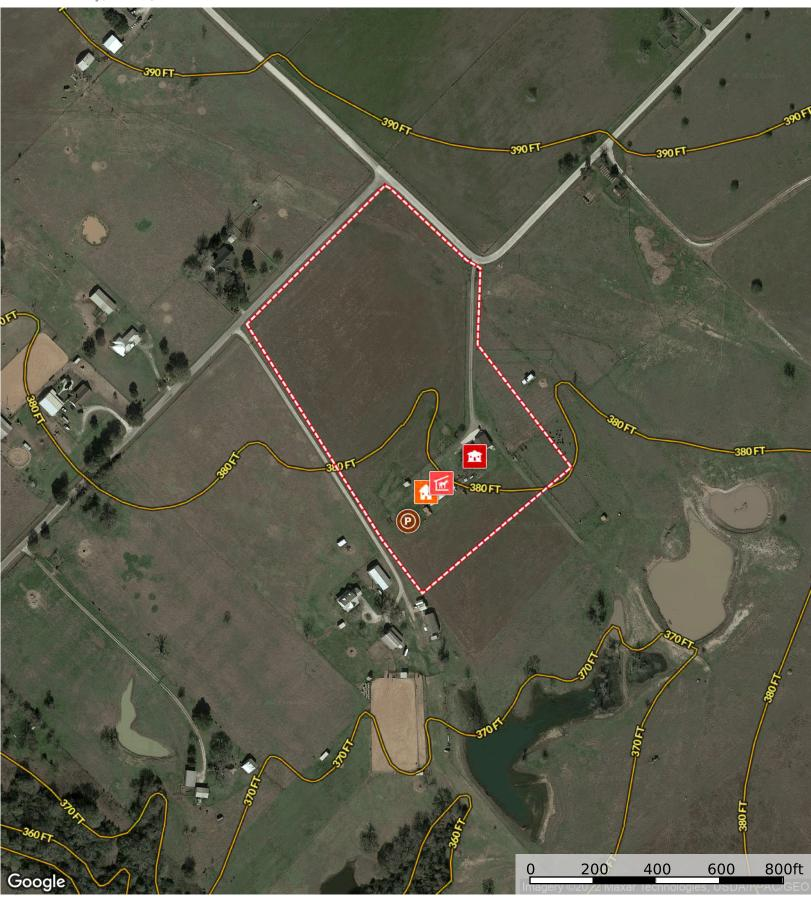
Pond / Tank

Boundary

6955 Bickham Cemetery Rd

Brazos County, Texas, 15 AC +/-





Horse Stall



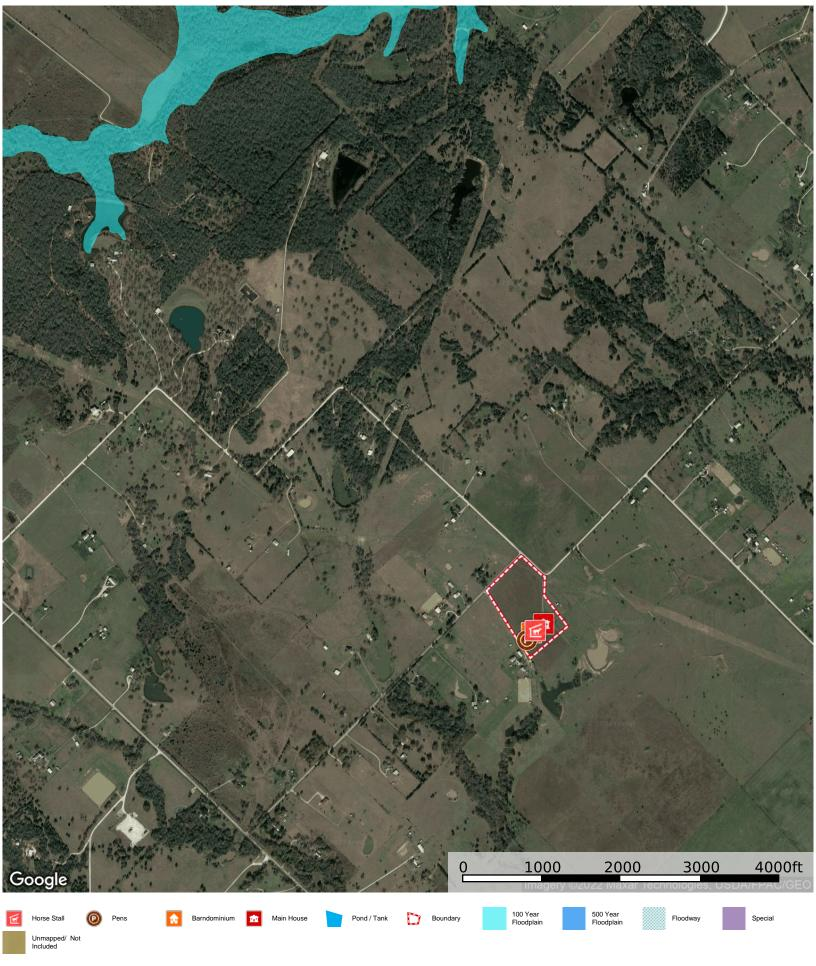


Pond / Tank



Brazos County, Texas, 15 AC +/-





Brazos County, Texas, 15 AC +/-





Boundary 15.2 ac

| SOIL CODE | SOIL DESCRIPTION | ACRES | % | СРІ | NCCPI | CAP |
|-----------|--|--------|-------|-----|-------|-----|
| TaA | Tabor fine sandy loam, 0 to 2 percent slopes | 15.2 | 100.0 | 0 | 49 | 3s |
| TOTALS | | 15.2(* | 100% | - | 49.0 | 3.0 |

^(*) Total acres may differ in the second decimal compared to the sum of each acreage soil. This is due to a round error because we only show the acres of each soil with two decimal.



Grazing Cultivation

- (c) climatic limitations (e) susceptibility to erosion
- (s) soil limitations within the rooting zone (w) excess of water