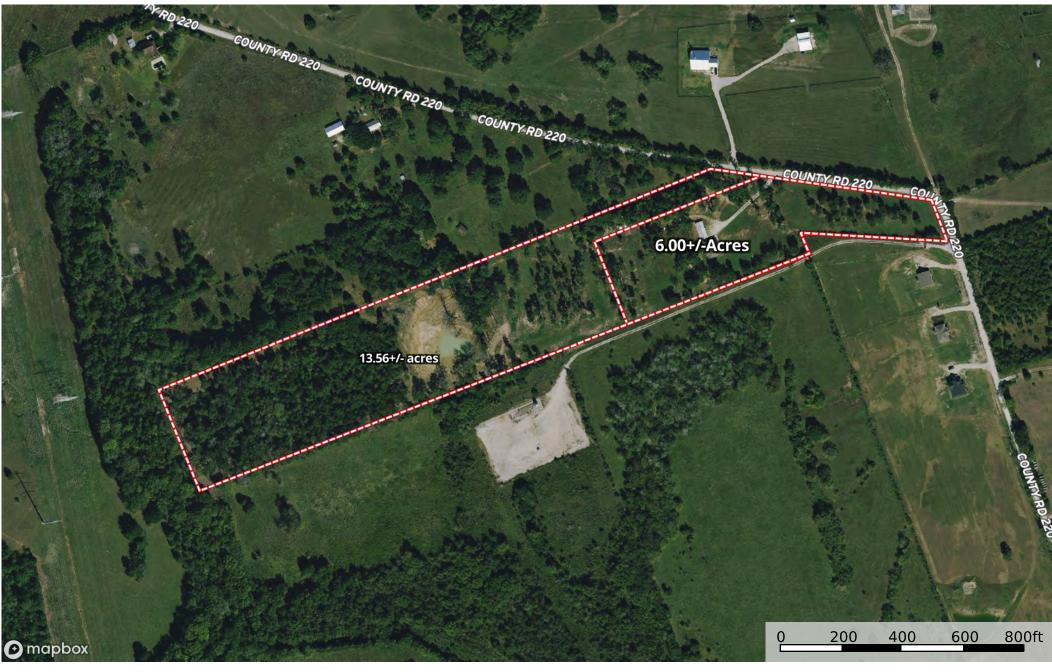
Grimes County, Texas, AC +/-







Grimes County, Texas, AC +/-



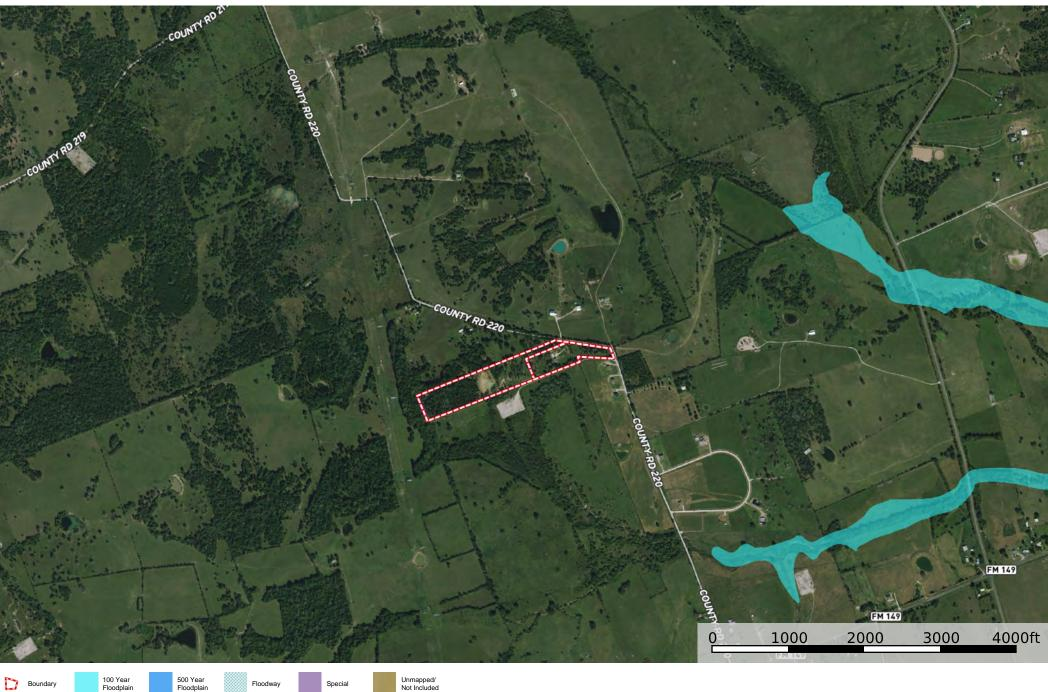




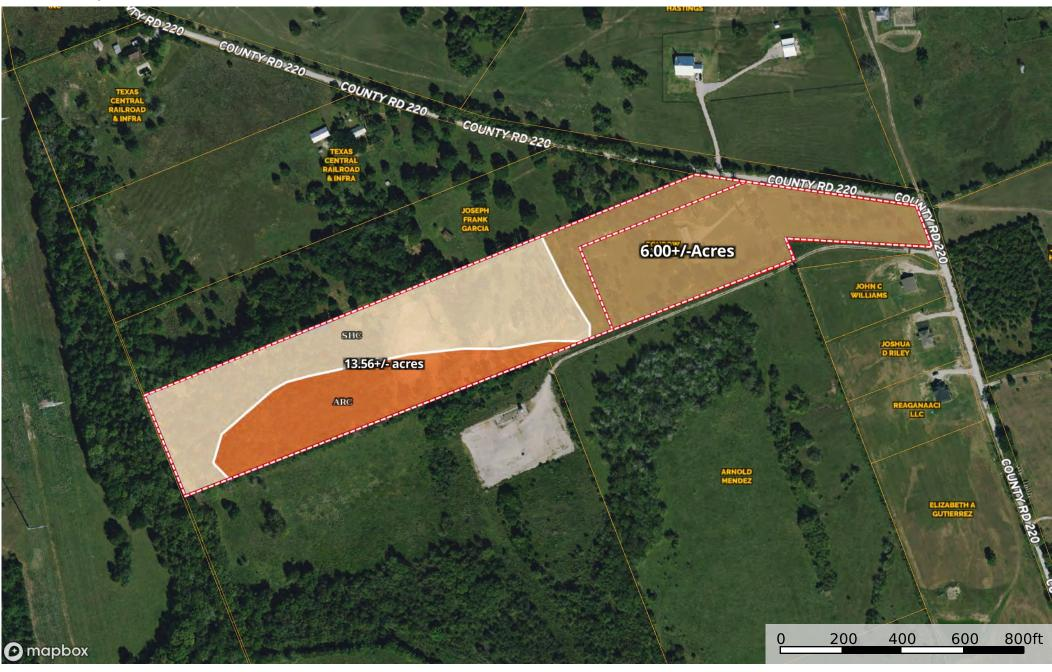
Boundary

Grimes County, Texas, AC +/-











| Boundary 19.59 ac

SOIL CODE	SOIL DESCRIPTION	ACRES	%	CPI	NCCPI	CAP
AnC	Annona fine sandy loam, 1 to 5 percent slopes	7.69	39.25	0	55	4e
ShC	Shiro loamy fine sand, 1 to 5 percent slopes	7.66	39.1	0	32	Зе
ArC	Arol fine sandy loam, 1 to 5 percent slopes	4.24	21.64	0	33	4e
TOTALS		19.59(*)	100%	-	41.25	3.61

^(*) Total acres may differ in the second decimal compared to the sum of each acreage soil. This is due to a round error because we only show the acres of each soil with two decimal.



Grazing Cultivation

- (c) climatic limitations (e) susceptibility to erosion
- (s) soil limitations within the rooting zone (w) excess of water